


Adventure cruises by Jean-Louis Étienne 2023 SEASON

Each trip holds a promise : to go and provoke the unexpected.



I built the sailing ship Perseverance to assist the Polar POD expedition, she offers you a unic chance to travel enboard a ship built for adventure and science.

Exclusive ecotourism cruises abord a mythical boat that will be used for the greatest polar expedition of modern times.

With Perseverance, adventure will become real.

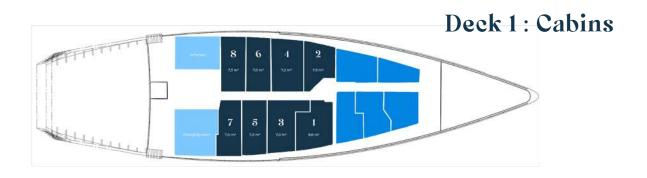
Whether she's whispering or screaming, her voice will be irresistible !

Autor fear las

Jean-Louis Étienne M.D. Explorer Eco-designed to reduce the environmental impact, Perseverance offers you ethical journey committed to the preservation of ecosystems.



THE SHIP




Deck 2 : restaurant & Lounge

Robert Falcon Scott - 1 double bed - 2 passengers
 Fridtjof Nansen - 1 double bed - 2 passengers
 Roald Amundsen - 2 bunk beds - 2 passengers
 Ernest Shackleton - 2 bunk beds - 2 passengers

Jean-Baptiste Charcot - 1 double bed - 2 passengers
Salomon August Andrée - 1 double bed - 2 passengers
Jean-Louis Etienne - 2 bunk beds - 2 passengers
Robert Peary - 2 bunk beds - 2 passengers

LA VIE À BORD

Developed with simplicity and elegance, Perseverance offers you all the necessary comfort for relaxation and observation.



COMMON AREAS

Take advantage of the exterior decks to enter into communion with the cross landscapes.

Treat yourself to a moment of relaxation in the panoramic lounge view.

The lounge, located on the upper deck, will also be your restaurant during the cruise.

With the captain's authorization, you will be able to access the navigation bridge to observe officers'work and understand an exploration vessel's life.

A scientific room, located on the lower deck, can be used to host conferences, film screenings or the work in a quiet environment.



Each cabin honors a Polar explorer and is designed to embrace the gentle way of life.

CABINS TYPE





Double bed cabins

Bunk beds cabins

ACTIVITIES

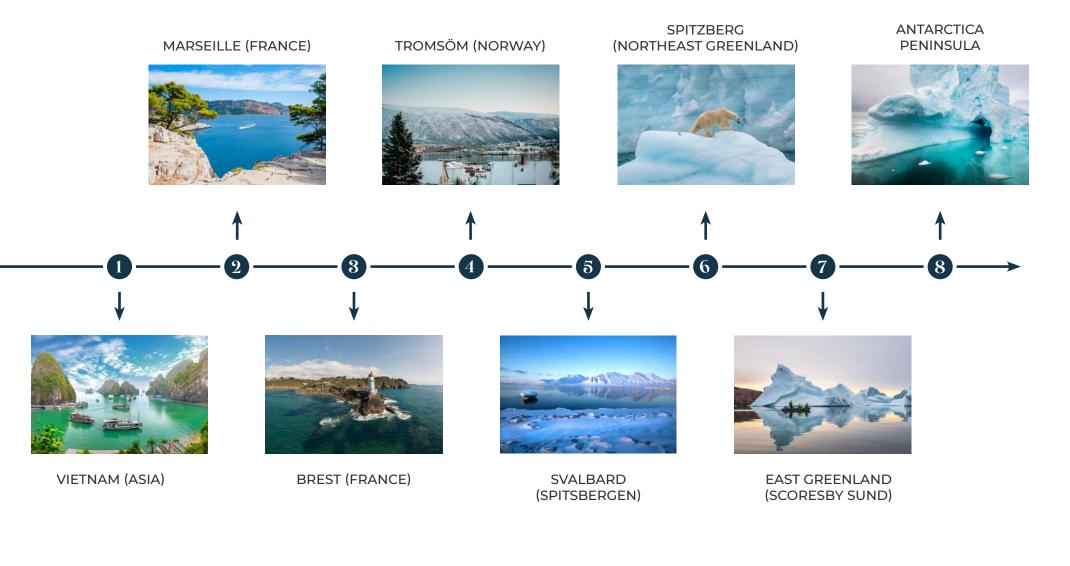
Activities according to destination :

- Navigation & Navigation training
- Fauna & Flora observation
- Hiking Snowshoeing
- Excursion en annexe
- Polar bath
- Landing on ice
- Conferences Participatory sciences



Illustration © Nicolas Gagnon / Luxigon

CRUISES



The price includes full board on board, excursions planned in the program, guide services if included in the program.

Are excluded f rom the price: flights and transfers to/from the ship, administrative costs related to entry/exit of the country of embarkation and disembarkation, consumption of alcohol, purchases on board, tips, communication costs, excursions and activities not included in the program, cancellation, repatriation or personal insurance.

HO CHI MINH CITY (VIETNAM) / MARSEILLE (FRANCE)

Participate in life on board and become a passenger-crew member of a mythical ship. A unique opportunity to live at the pace of sailors and to immerse yourself in the high seas.

An authentic maritime and human adventure through the most important maritime corridor in South-East Asia (Strait of Malacca) and the Suez Canal (Egypt) which allows you to pass from the Red Sea to the Mediterranean.

Live at the rhythm of the long-distance navigation and learn the daily life of each function on board. From the bridge to the engine room, you will discover the elements that lead to making the right nautical decisions and to directing the course of the voyage.

It is also a journey that invites contemplation and meditation, far from the coast in the immensity of the ocean. A deep personal quest, under a kaleidoscope of varied landscapes, dictated by the weather conditions.

TRANSIT	48 nights / 49 days	
Vietnam > France		
Ho chi min > Marseille		
MARCH - APRIL	From 13/03/23 to 30/04/23	
PRICE		
Bunk Bed Cabin	7 200 € /pers	
Double Bed Cabin	8 640 € /pers	





MARSEILLE / BREST

Discover the Polar POD expedition's supply ship for the first time. Be the first passengers on this cruise ship !

Participate in the life on board and become a passenger-crew member of a mythical ship. A unique opportunity to live at the pace of sailors by passing from the Mediterranean to the Atlantic through the Strait of Gibraltar, separation between Africa and Europe.

An authentic maritime and human adventure.

TRANSIT	4 nights / 5 days	
France		
Marseille > Brest		
MAY	From 04/05/23 to 15/05/23	
PRICE		
Bunk Bed Cabin	3 300 € /pers	
Double Bed Cabin	3 960 € /pers	





BREST (FRANCE) / TROMSÖ (NORWAY)

Discover the Polar POD expedition's supply ship for the first time. Be the first passengers on this cruise ship !

Participate in the life on board and become a passenger-crew member of a mythical ship. A unique opportunity to live at the rhythm of the sailors by doing scenic navigation along the Norwegian coast and the Fjords.

An authentic maritime and human adventure.

TRANSIT	10 nights / 11 days	
France > Norway		
Brest > Tromsö		
MAY	From 19/05/23 to 29/05/23	
PRICE		
Bunk Bed Cabin	2 500 € /pers	
Double Bed Cabin	3 000 € /pers	





TROMSÖ (NORWAY) / SVALBARD

Discover the Polar POD expedition's supply ship for the first time. Be the first passengers on this cruise ship !

Participate in the life on board and become a passenger-crew member of a mythical ship. A unique opportunity to live at the pace of sailors by arriving at the gates of the Arctic by sea, crossing cetaceans along the way and discovering southern Svalbard.

An authentic maritime and human adventure.

TRANSIT	5 nights / 6 days	
Tromso > Svalbard		
Tromsö > Longyearbyen		
MAY - JUNE	From 31/05/23 to 05/06/23	
PRICE		
Bunk Bed Cabin	1 250 € /pers	
Double Bed Cabin	1500 € /pers	





SVALBARD (SPITSBERGEN) WITH FÉRIAL, PHOTOGRAPHER

Accompanied by Férial, emotional photographer, you will discover the Svalbard archipelago, also called Spitzbergen, from the name of its main island.

Located well beyond the Arctic Circle and a true jewel of the Norwegian High Arctic islands, the Svalbard archipelago is a unique place, tinged with a rich history, which has attracted explorers from all over the world since the end of the 16th century. You will be blown away by this land that the Vikings nicknamed «The Cold Land».

SVALBARD		
Longyearbyen <> Longyearbyen		
8 nights / 9 days		
JUNE	From 05/06/23 to 13/06/23	
	From 13/06/23 to 21/06/23	
PRIX		
Bunk Bed Cabin	7 454 € /pers	
Double Bed Cabin	8 945 € /pers	
PRIVATISATION		
74 541 €		

Routes have no contractual value and stopovers may be subject to change depending on weather conditions.





Day 1 🏼 🌻

Longyearbyen

Visit of the polar village and possibility to visit the polar museum. Boarding at 17:00. Presentation of the ship, the crew and the navigation to come.

Day 2 to 8

Navigation & Discovery

Sea expedition in the West and North zone of the island of Spitsbergen. The trip is guided by nature, weather and ice. Our experts compose a unique itinerary that invites you to the most complete experience possible and favors encounters with wildlife.

Virgo hamna

At the gateway to the North Pole, this place rich in history was once a port of departure for many expeditions but also for whalers. The strategic position of the site and its history give it a unique character in the region. It is an unmissable stopover and only possible for small groups of people. Walruses and harbor seals can sometimes be seen.

Smeerenburg & Fair Haven

This is where William Barrent first discovered the existence of Svalbard. A favorite region of whalers and still today of cetaceans, it also offers a diversity of landscapes that makes it very attractive. It is also one of the rare places where you can observe common seals (especially towards Sally Hamna or Virgo Hamna). It is also a place of passage and hunting appreciated by bears.

Kongsfjord

Kongsfjord is one of the richest and most beautiful fjords in the whole archipelago. Scientists have chosen it to establish the Ny-Alesund research station because of its particularity and diversity in fauna, flora and glaciology.

You will indeed be able to observe a geological diversity like the pyramidal forms of the summits of the 3 crowns or the point of Kvadehuken or the cavities of basalts of Blomsteroya.

The glaciers all have their own specificity and illustrate different stages of formation and you can observe large icebergs of various colors that have washed up on the bottom of the fjord.

The fauna is also fond of this place in which it is not rare to observe: birds, reindeers, polar foxes and bears.

The history has sheltered several attempts to exploit the richness of this land as the marble quarry of New London whose ruins remain accessible.

Sally Hamna

Only accessible by small boat, this paradisiacal enclave offers a splendid view of the North West Islands. A short hike leads you to an inland lake and a secret glacier. Remains of whaling stations also testify to the use of this unique place. Arctic terns are often seen in the vicinity.

Raudfjord

Hamiltonbukta was born from the retraction of a glacier which revealed a labyrinth of islands in which one can easily circulate by zodiac. On the edge of this old glacier, a bird cliff. A little further in the fjord, several hiking sites.

Day 2 to 8 🔍 Wood and Liefdefjord

Word for word «love fjord», this is an unmissable stopover near the Monaco glacier to observe its deep blue. Around Texas Bar, the Andoya Islands offer many opportunities for wildlife observation.

The Mushamna lagoon is also worth the detour, often very popular with belugas, bears and reindeer. You can also visit a trapper's cabin!

Fives miles lake

This place is not very well known and not very accessible because it does not always appear on the maps! It is the only canyon in Svalbard! You can go up to the inner lake and glacier at the source by a hike of about 2 hours. It is a unique and preserved place, the tundra is luxuriant.

Hinlopen

The Hinlopen Strait separates the two largest islands of the archipelago: Spitzbergen and Nordaustlandet. It is occupied in a variable way by the ice at this period and we will try to reach it to observe the fauna which migrates from the West to the East by the ice occupying the strait. According to the possibilities we will go to some remarkable sites of the strait.

Many cetaceans pass through the currents of the strait and the navigation is scenic.

Trygga hamna

At the entrance of the Isfjord, this bay is particularly known for its cliffs and for the biological diversity that it hosts. We often find different kinds of animals and the beach often allows to approach easily to observe them better.

Bellsund

Located in the south-western part, Bellsund is one of the places of this coast where the ice of fjord remains until late in the year. It is an ideal place to hunt for bears and is a simple migration route for them to go from the West to the East. Although they do not have a sedentary environment, belugas are also found quite often near the shores of this fjord.

Hornsund

This fjord shelters the highest peaks of the archipelago. It is also known for the bays covered with glaciers. Some consider it the most beautiful fjord of the archipelago. Its reliefs offer superb points of view. It is also the shortest way to reach the west and the east by land and therefore a favorite migration route for bears.

Day 9 • Longyearbyen

Breakfast on board and disembarkation at 9am.

SVALBARD (SPITSBERGEN) WITH FLORIAN LEDOUX. PHOTOGRAPHER

Accompanied by Florian Ledoux, polar photographer and cameraman, you will discover the Svalbard archipelago, also called Spitzbergen, from the name of its main island.

Located well beyond the Arctic Circle and a true jewel of the Norwegian High Arctic islands, the Svalbard archipelago is a unique place, tinged with a rich history, which has attracted explorers from all over the world since the end of the 16th century. You will be blown away by this land that the Vikings nicknamed «The Cold Land».

	Longyearbyen	<> Longyearbyen	
8 nights	s / 9 days	10 nights	s / 11 days
JUNE	From 21/06/23 to 29/06/23	JUNE - JULY	From 29/06/23 to 09/07/23
	PI	RIX	
Bunk Bed Cabin	7 454 € /pers	Bunk Bed Cabin	9 318 € /pers
Double Bed Cabin	8 945 € /pers	Double Bed Cabin	11 181 € /pers
	PRIVAT	ISATION	
74	541€	93 17	73€

Routes have no contractual value and stopovers may be subject to change depending on weather conditions.





Day 1 O Longyearbyen

8 or 10

Visit of the polar village and possibility to visit the polar museum. Boarding at 17:00. Presentation of the ship, the crew and the navigation to come.

Day 2 to O Navigation & Discovery

Sea expedition in the West and North zone of the island of Spitsbergen. The trip is guided by nature, weather and ice. Our experts compose a unique itinerary that invites you to the most complete experience possible and favors encounters with wildlife.

Virgo hamna

At the gateway to the North Pole, this place rich in history was once a port of departure for many expeditions but also for whalers. The strategic position of the site and its history give it a unique character in the region. It is an unmissable stopover and only possible for small groups of people. Walruses and harbor seals can sometimes be seen.

Smeerenburg & Fair Haven

This is where William Barrent first discovered the existence of Svalbard. A favorite region of whalers and still today of cetaceans, it also offers a diversity of landscapes that makes it very attractive. It is also one of the rare places where you can observe common seals (especially towards Sally Hamna or Virgo Hamna). It is also a place of passage and hunting appreciated by bears.

Kongsfjord

Kongsfjord is one of the richest and most beautiful fjords in the whole archipelago. Scientists have chosen it to establish the Ny-Alesund research station because of its particularity and diversity in fauna, flora and glaciology.

You will indeed be able to observe a geological diversity like the pyramidal forms of the summits of the 3 crowns or the point of Kvadehuken or the cavities of basalts of Blomsteroya.

The glaciers all have their own specificity and illustrate different stages of formation and you can observe large icebergs of various colors that have washed up on the bottom of the fjord.

The fauna is also fond of this place in which it is not rare to observe: birds, reindeers, polar foxes and bears.

The history has sheltered several attempts to exploit the richness of this land as the marble quarry of New London whose ruins remain accessible.

Sally Hamna

Only accessible by small boat, this paradisiacal enclave offers a splendid view of the North West Islands. A short hike leads you to an inland lake and a secret glacier. Remains of whaling stations also testify to the use of this unique place. Arctic terns are often seen in the vicinity.

Day 2 to • 8 or 10

Raudfjord

Hamiltonbukta was born from the retraction of a glacier which revealed a labyrinth of islands in which one can easily circulate by zodiac. On the edge of this old glacier, a bird cliff. A little further in the fjord, several hiking sites.

Wood and Liefdefjord

Word for word «love fjord», this is an unmissable stopover near the Monaco glacier to observe its deep blue. Around Texas Bar, the Andoya Islands offer many opportunities for wildlife observation.

The Mushamna lagoon is also worth the detour, often very popular with belugas, bears and reindeer. You can also visit a trapper's cabin!

Fives miles lake

This place is not very well known and not very accessible because it does not always appear on the maps! It is the only canyon in Svalbard! You can go up to the inner lake and glacier at the source by a hike of about 2 hours. It is a unique and preserved place, the tundra is luxuriant.

Hinlopen

The Hinlopen Strait separates the two largest islands of the archipelago: Spitzbergen and Nordaustlandet. It is occupied in a variable way by the ice at this period and we will try to reach it to observe the fauna which migrates from the West to the East by the ice occupying the strait. According to the possibilities we will go to some remarkable sites of the strait.

Many cetaceans pass through the currents of the strait and the navigation is scenic.

Trygga hamna

At the entrance of the Isfjord, this bay is particularly known for its cliffs and for the biological diversity that it hosts. We often find different kinds of animals and the beach often allows to approach easily to observe them better.

Bellsund

Located in the south-western part, Bellsund is one of the places of this coast where the ice of fjord remains until late in the year. It is an ideal place to hunt for bears and is a simple migration route for them to go from the West to the East. Although they do not have a sedentary environment, belugas are also found quite often near the shores of this fjord.

Hornsund

Longyearbyen

This fjord shelters the highest peaks of the archipelago. It is also known for the bays covered with glaciers. Some consider it the most beautiful fjord of the archipelago. Its reliefs offer superb points of view. It is also the shortest way to reach the west and the east by land and therefore a favorite migration route for bears.

Ny-Alesund Scientific Village

The northernmost scientific community in the world. Museum. Souvenir store. Post office and stamp . Cost of the stopover + visit for 12 passengers: about 80 € /person

Day 9 or 11

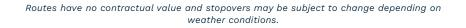
Breakfast on board and disembarkation at 9am.

SVALBARD (SPITSBERGEN) WITH JEAN-LOUIS ETIENNE 1

The Svalbard archipelago, also known as Spitsbergen, from the name of its main island, is located well beyond the Arctic Circle. The Svalbard archipelago is a unique place, with a rich history, which has attracted explorers from all over the world since the end of the 16th century.

Nature is unforgiving and fragile, which is why more than half of Svalbard is protected, but it is also the kingdom of the polar bear that reigns over this territory. You will be amazed by this land that the Vikings nicknamed «The Cold Land».

SVALBARD (WITH JLE)		
Longyearbyen <> Longyearbyen		
10 nights / 11 days		
JULY From 09/07/23 to 19/07/23		
PRICE		
Bunk Bed Cabin	10 588 € /pers	
Double Bed Cabin	12 706 € /pers	
PRIVATISATION		
105 882 €		







Day] O Longyearbyen

Visit of the polar village and possibility to visit the polar museum. Boarding at 17:00. Presentation of the ship, the crew and the navigation to come.

Day 2 to 10 O Navigation d'expédition

Sea expedition in the West and North zone of the island of Spitsbergen. The trip is guided by nature, weather and ice. Our experts compose a unique itinerary that invites you to the most complete experience possible and favors encounters with wildlife.

Virgo hamna

At the gateway to the North Pole, this place rich in history was once a port of departure for many expeditions but also for whalers. The strategic position of the site and its history give it a unique character in the region. It is an unmissable stopover and only possible for small groups of people. Walruses and harbor seals can sometimes be seen.

Smeerenburg & Fair Haven

This is where William Barrent first discovered the existence of Svalbard. A favorite region of whalers and still today of cetaceans, it also offers a diversity of landscapes that makes it very attractive. It is also one of the rare places where you can observe common seals (especially towards Sally Hamna or Virgo Hamna). It is also a place of passage and hunting appreciated by bears.

Kongsfjord

Kongsfjord is one of the richest and most beautiful fjords in the whole archipelago. Scientists have chosen it to establish the Ny-Alesund research station because of its particularity and diversity in fauna, flora and glaciology.

You will indeed be able to observe a geological diversity like the pyramidal forms of the summits of the 3 crowns or the point of Kvadehuken or the cavities of basalts of Blomsteroya.

The glaciers all have their own specificity and illustrate different stages of formation and you can observe large icebergs of various colors that have washed up on the bottom of the fjord.

The fauna is also fond of this place in which it is not rare to observe: birds, reindeers, polar foxes and bears.

The history has sheltered several attempts to exploit the richness of this land as the marble quarry of New London whose ruins remain accessible.

Sally Hamna

Only accessible by small boat, this paradisiacal enclave offers a splendid view of the North West Islands. A short hike leads you to an inland lake and a secret glacier. Remains of whaling stations also testify to the use of this unique place. Arctic terns are often seen in the vicinity.

A little further in the fjord, several hiking sites.

Day 2 to 10 🔍

Raudfjord

Hamiltonbukta was born from the retraction of a glacier which revealed a labyrinth of islands in which one can easily circulate by zodiac. On the edge of this old glacier, a bird cliff. A little further in the fjord, several hiking sites.

Wood and Liefdefjord

Word for word «love fjord», this is an unmissable stopover near the Monaco glacier to observe its deep blue. Around Texas Bar, the Andoya Islands offer many opportunities for wildlife observation.

The Mushamna lagoon is also worth the detour, often very popular with belugas, bears and reindeer. You can also visit a trapper's cabin!

Fives miles lake

This place is not very well known and not very accessible because it does not always appear on the maps! It is the only canyon in Svalbard! You can go up to the inner lake and glacier at the source by a hike of about 2 hours. It is a unique and preserved place, the tundra is luxuriant.

Hinlopen

The Hinlopen Strait separates the two largest islands of the archipelago: Spitzbergen and Nordaustlandet. It is occupied in a variable way by the ice at this period and we will try to reach it to observe the fauna which migrates from the West to the East by the ice occupying the strait. According to the possibilities we will go to some remarkable sites of the strait.

Many cetaceans pass through the currents of the strait and the navigation is scenic.

Trygga hamna

At the entrance of the Isfjord, this bay is particularly known for its cliffs and for the biological diversity that it hosts. We often find different kinds of animals and the beach often allows to approach easily to observe them better.

Bellsund

Located in the south-western part, Bellsund is one of the places of this coast where the ice of fjord remains until late in the year. It is an ideal place to hunt for bears and is a simple migration route for them to go from the West to the East. Although they do not have a sedentary environment, belugas are also found quite often near the shores of this fjord.

Hornsund

Longyearbyen

This fjord shelters the highest peaks of the archipelago. It is also known for the bays covered with glaciers. Some consider it the most beautiful fjord of the archipelago. Its reliefs offer superb points of view. It is also the shortest way to reach the west and the east by land and therefore a favorite migration route for bears.

Ny-Alesund Scientific Village

The northernmost scientific community in the world. Museum. Souvenir store. Post office and stamp . Cost of the stopover + visit for 12 passengers: about 80 € /person

Breakfast on board and disembarkation at 9am.

SVALBARD (SPITSBERGEN) WITH JEAN-LOUIS ETIENNE 2

The Svalbard archipelago, also known as Spitsbergen, from the name of its main island, is located well beyond the Arctic Circle. The Svalbard archipelago is a unique place, with a rich history, which has attracted explorers from all over the world since the end of the 16th century.

Nature is unforgiving and fragile, which is why more than half of Svalbard is protected, but it is also the kingdom of the polar bear that reigns over this territory. You will be amazed by this land that the Vikings nicknamed «The Cold Land».

SVALBARD (WITH JLE)		
Longyearbyen <> Longyearbyen		
12 nights / 13 days		
JULY	From 19/07/23 to 31/07/23	
PRICE		
Bunk Bed Cabin	12 706 € /pers	
Double Bed Cabin	15 247 € /pers	
PRIVATISATION		
127 058 €		

Routes have no contractual value and stopovers may be subject to change depending on weather conditions.



Day 1 🌼

Longyearbyen

Visit of the polar village and possibility to visit the polar museum. Boarding at 17:00. Presentation of the ship, the crew and the navigation to come.

Day 2 to 12 O Navigation & Discovery

Sea expedition in the West and North zone of the island of Spitsbergen. The trip is guided by nature, weather and ice. Our experts compose a unique itinerary that invites you to the most complete experience possible and favors encounters with wildlife.

Virgo hamna

At the gateway to the North Pole, this place rich in history was once a port of departure for many expeditions but also for whalers. The strategic position of the site and its history give it a unique character in the region. It is an unmissable stopover and only possible for small groups of people. Walruses and harbor seals can sometimes be seen.

Smeerenburg & Fair Haven

This is where William Barrent first discovered the existence of Svalbard. A favorite region of whalers and still today of cetaceans, it also offers a diversity of landscapes that makes it very attractive. It is also one of the rare places where you can observe common seals (especially towards Sally Hamna or Virgo Hamna). It is also a place of passage and hunting appreciated by bears.

Kongsfjord

Kongsfjord is one of the richest and most beautiful fjords in the whole archipelago. Scientists have chosen it to establish the Ny-Alesund research station because of its particularity and diversity in fauna, flora and glaciology.

You will indeed be able to observe a geological diversity like the pyramidal forms of the summits of the 3 crowns or the point of Kvadehuken or the cavities of basalts of Blomsteroya.

The glaciers all have their own specificity and illustrate different stages of formation and you can observe large icebergs of various colors that have washed up on the bottom of the fjord.

The fauna is also fond of this place in which it is not rare to observe: birds, reindeers, polar foxes and bears.

The history has sheltered several attempts to exploit the richness of this land as the marble quarry of New London whose ruins remain accessible.

Sally Hamna

Only accessible by small boat, this paradisiacal enclave offers a splendid view of the North West Islands. A short hike leads you to an inland lake and a secret glacier. Remains of whaling stations also testify to the use of this unique place. Arctic terns are often seen in the vicinity.

Raudfjord

Hamiltonbukta was born from the retraction of a glacier which revealed a labyrinth of islands in which one can easily circulate by zodiac. On the edge of this old glacier, a bird cliff. A little further in the fjord, several hiking sites

Day 2 to 12 🔍 Wood and Liefdefjord

Word for word «love fjord», this is an unmissable stopover near the Monaco glacier to observe its deep blue. Around Texas Bar, the Andoya Islands offer many opportunities for wildlife observation.

The Mushamna lagoon is also worth the detour, often very popular with belugas, bears and reindeer. You can also visit a trapper's cabin!

Fives miles lake

This place is not very well known and not very accessible because it does not always appear on the maps! It is the only canyon in Svalbard! You can go up to the inner lake and glacier at the source by a hike of about 2 hours. It is a unique and preserved place, the tundra is luxuriant.

Hinlopen

The Hinlopen Strait separates the two largest islands of the archipelago: Spitzbergen and Nordaustlandet. It is occupied in a variable way by the ice at this period and we will try to reach it to observe the fauna which migrates from the West to the East by the ice occupying the strait. According to the possibilities we will go to some remarkable sites of the strait.

Many cetaceans pass through the currents of the strait and the navigation is scenic.

Trygga hamna

At the entrance of the Isfjord, this bay is particularly known for its cliffs and for the biological diversity that it hosts. We often find different kinds of animals and the beach often allows to approach easily to observe them better.

If Nordaustlandet tour ------

7 islands

The northernmost archipelago in the world. These islands are home to a lot of wildlife that sits there in a privileged way with easy and quick access to the ice. Walruses, bears and polar foxes are often found here. From here you can see the North of Spitzberg and its peaks.

Brasevlbreen & Isisbukta

180 km long, it is the largest glacier front in Europe and Austfonna the 3rd largest ice cap in the world. Navigation along the front will offer you an unforgettable panorama by inviting you to observe the changes in the structure and colour of the ice. Depending on the period, waterfalls emanating from the rivers of the glacier can be observed on the western part. The eastern part is emerging and creates many icebergs that drift in the area.

Storoya

This island, located to the east of Nordaustlandet, is partly covered by an ice cap. Many walrus colonies live here and it is also a hunting ground for bears.

Karl XII

This island with its singular shape is inaccessible but offers unique rock structures and an exceptional place for bears to spend the summer. At the same time close to the ice but on land, it is an ideal compromise to wait for the return of winter. In the middle of the sea, it gives the feeling of arriving on a mysterious newly discovered island.

Day 2 to 12 🌻

Ny-Alesund Scientific Village

The northernmost scientific community in the world. Museum. Souvenir store. Post office and stamp . Cost of the stopover + visit for 12 passengers: about 80 \in /person

If Spitzberg tour ------

Heley or Freemansundet

One is the smallest strait of the archipelago and the other the largest. Both contain a lot of wildlife and ice caught by the currents. Depending on the nautical configuration, you have to dial to take one or the other in order to access the south-eastern part of Spitzberg.

Storfjord

"grand fjord" is the widest of the archipelago, the cetaceans find many food sources and here you will see the largest icebergs in the northern area. Some do several Km of nevergure!

Bellsund

Located in the south-western part, Bellsund is one of the places of this coast where the ice of fjord remains until late in the year. It is an ideal place to hunt for bears and is a simple migration route for them to go from the West to the East. Although they do not have a sedentary environment, belugas are also found quite often near the shores of this fjord.

Hornsund

This fjord shelters the highest peaks of the archipelago. It is also known for the bays covered with glaciers. Some consider it the most beautiful fjord of the archipelago. Its reliefs offer superb points of view. It is also the shortest way to reach the west and the east by land and therefore a favorite migration route for bears.

Day 13 🔍

Longyearbyen Breakfast on board and disembarkation at 9am.

SPITZBERG / NORTHEAST GREENLAND WITH JEAN-LOUIS ETIENNE

Discovery of the west coast of Svalbard and the Scoresby Sund Fjord.

GRAND EST	16 nights / 17 days	
WITH JLE		
Longyearbyen > Akureyri		
JULY - AUGUST	From 31/07/23 to 16/08/23	
PRICE		
Bunk Bed Cabin	16 941 € /pers	
Double Bed Cabin	20 329 € /pers	
PRIVATISATION		
169 411 €		

Routes have no contractual value and stopovers may be subject to change depending on weather conditions.





Day1 ●	Longyearbyen Embarkation on board at 5 p.m. Presentation of the ship, the crew and the navigation to come. Try excursion equipment.
Day 2 to 3 •	Navigation & Expedition West Coast of Svalbard Kongfjord
1	The Kongfjord is one of the richest and most beautiful fjords in the whole archipelago. Scientists chose it to establish the Ny-Alesund research sta- tion because of its particularity and diversity in fauna, flora and glaciology.
100.000	You will indeed be able to observe a geological diversity such as the pyramidal shapes of the summits of the 3 crowns or the point of Kvadehuken or the basalt cavities of Blomsteroya.
	The glaciers all have their specificity and illustrate different stages of formation and you will be able to observe large icebergs in various colors that have washed up in the bottom of the fjord.
	The fauna is also fond of this place in which it is not uncommon to observe: birds, reindeer, polar foxes and bears.
	History has housed several attempts to exploit the wealth of this land such as the New London Marble quarry, the ruins of which remain accessible.
	Magdalenefjorden The bay of the madeleine has something poetic with its handle which, like a natural port, protects against the vagaries of the weather. You can ob- serve imposing glaciers, often a source of food for walruses. It is a site that lends itself very well to hiking too.
	Trygga hamna
	At the entrance to the Isfjord, this bay is particularly known for its cliffs and for the biological diversity it hosts. There are often different kinds of ani- mals there and the beach often makes it easy to approach them to better observe them.
Day 4 to 7 🔹	Arctic polar sea ice navigation
	Crossing from Svalbard to Greenland to meet the Arctic polar pack ice. A route worthy of explorers with possible encounters with bears on ice.

Day 8 to 15 🌻

Great East Greenland navigation

Franz Joseph

Franz Joseph and KOng Oscar Fjord are part of the large North East nature reserve and are exceptionally wild and protected areas, with very limited access.

Rode Fjord

Known for its red rocks which contrast with the blue of gigantic drifting icebergs. An unmissable stopover.

Hall Bredning

This bay is known for the gigantic icebergs it hosts. A real slalom among shapeshifting ice giants. A journey into a world of ice.

Ittoqqortoormiit

The most remote village of any civilization and the closest to the great park of eastern greenland. The community living there lives mainly from fishing and hunting. A unique opportunity to perceive the cultural life in the wildest part of Greenland.

Hekla Haven

Named after the expedition ship used by Carl Ryder during the exploration of Northeast Greenland from 1891-92. Along with the remains of the expedition hut are older Inuit remains, as well as great tundra walks, wildlife, and exceptional geology.

Fohnfjord

Steep-sided basalt fjord on the south side of Milneland. Some cliffs rise to more than 2000 meters.

Harefjord

It is one of the most densely vegetated parts of the fjord. Also a popular place for musk oxen and other types of mammals and polar birds. It is a place that lends itself perfectly to walking and which allows you to have breathtaking views of the fjord and its icebergs.

Øfjord and bear Island (Jytteshavn)

One of the most spectacular sites in Scoresby sund with its granite cliffs. The channel between Bear Island, which as its name suggests is a favorite place for polar bears, and Milne Land, gives a superb view and opening onto the fjord. A walk to Jytteshavn is highly recommended for the views. Especially at sunset.

Day 15 to 16 Offshore sailing to Greenland

Day 17

Akureyri Breakfast on board and disembarkation at 9am.

GROENLAND EST - SCORESBY SUND

Exceptional trip to discover the largest island in the world, symbol of the Great North.

Glaciers, icebergs, fjords and northern lights (from September to May) will make you discover the beauty of these icy immensities.

GROENLAND EST	16 nights / 17 days	
Akureyri <> Akureyri		
AUGUST	From 16/08/23 to 29/08/23	
AUGUST - SEPTEMBER	From 29/08/23 to 11/09/23	
PRICE		
Bunk Bed Cabin	11 012 € /pers	
Double Bed Cabin	13 214 € /pers	
PRIVATISATION		
110 118 €		

Routes have no contractual value and stopovers may be subject to change depending on weather conditions.



Day 1		Arrival at Akureyri Visit of the village. Find your Persévérance ship to embark from 5 p.m. We will welcome you on board with a presentation of the ship, the crew and the sailing ahead. Then watch the ship cast off from the outside decks
Day 2 to 3	¢	Offshore sailing to Greenland
Day 3 to 12 🔸		Navigation & Discovery Expedition at sea in the Scoresby sund. The journey is guided by nature, weather and ice. Our experts compose a unique itinerary that invites you to the most complete experience possible and encourages encounters with wildlife. Rode Fjord Known for its red rocks which contrast with the blue of gigantic drifting icebergs. An unmissable stopover.
	6	Hall Bredning This bay is known for the gigantic icebergs it hosts. A real slalom among shapeshifting ice giants. A journey into a world of ice. Ittogqortoormiit The most remote village of any civilization and the closest to the great park of eastern greenland. The community living there lives mainly from fishing and hunting. A unique opportunity to perceive cultural life in the wildest part of Greenland
		Hekla Haven Named after the expedition ship used by Carl Ryder during the exploration of Northeast Greenland from 1891-92. Along with the remains of the expedition hut are older Inuit remains, as well as great tundra walks, wildlife, and exceptional geology. Fohnfjord Steep-sided basalt fjord on the south side of Milneland. Some cliffs rise to more than 2000 meters
	Aves -	It is one of the most densely vegetated parts of the fjord. Also a popular place for musk oxen and other types of mammals and polar birds. It is a place that lends itself perfectly to walking and which allows you to have breathtaking views of the fjord and its icebergs. Øfjord and bear Island (Jytteshavn) One of the most spectacular sites in Scoresby sund with its granite cliffs. The channel between Bear Island, which as its name suggests is a favorite place for polar bears, and Milne Land, gives a superb view and opening onto the fjord. A walk to Jytteshavn is highly recommended for the views. Especially at sunset.

Day 12 to 13 • Offshore sailing to Greenland

Day 14 🖕

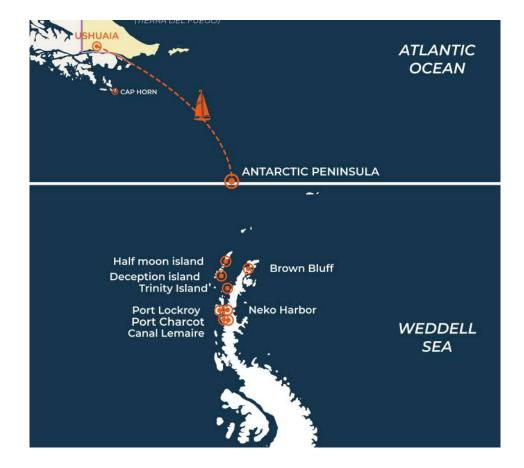
Akureyri Breakfast on board and disembarkation at 9am.

ANTARCTICA PENINSULA

Created by a polar explorer, this exceptional journey will make you discover the secrets of the peninsula while benefiting from the expertise of an extraordinary adventurer.

In the heart of the extreme lands, the white continent will hold out its arms to you by offering the spectacle of wild nature !

ANTARCTICA	20 nights / 21 days
Peninsul	a
Ushuaïa <> Us	shuaïa
OCTOBER - NOVEMBER	From 29/10/23 to 18/11/23
NOVEMBER - DECEMBER	From 18/11/23 to 08/12/23
DECEMBER	From 08/12/23 to 28/12/23
DECEMBER - JANUARY	From 28/12/23 to 17/01/24
JANUARY - FEBRUARY	From 17/01/24 to 06/02/24
PRICE	
Bunk Bed Cabin	28 235 €
Double Bed Cabin	33 882 €
PRIVATISA	
282 352	!€



Routes have no contractual value and stopovers may be subject to change depending on weather conditions.

Day 1 🌻

Ushuaia

Find your Perseverance ship and board from 6 p.m. We will welcome you on board with a presentation of the crew. And then you watch the ship cast off from the outside decks.

Day 2 to 20 O Navigation et escales en péninsule Antarctique

Explore this f rozen, wild and fascinating continent aboard the Perseverance. Terra Incognita where the ice plays with multiple reflections and nature offers you a breathtaking spectacle. A timeless escape into limitless immensity. Admire the whales from the outside deck, witness the life of penguins and their predators, killer whales, seals, leopards and other marine mammals. Listen to the resounding roar of seracs in emblematic passages, marvel at the majestic icebergs and glaciers that make this navigation a discovery imbued with emotion and nature.

Our guides will accompany you to make you relive the rich history of this white paradise for a long time coveted for its riches. The polar magic will carry you away in this highly emotional contemplation.

To get there, you will have to earn the emblematic passage of the Drake south of Cape Horn. A step shared by explorers throughout history, giving access to the white continent.

Possible stopover points:

Deception Island (South Shetland Islands) with its bay protected f rom winds and swells and its warm waters due to its still active volcano. A former whaling station, it is accessed by the forges of Neptune. a polar bath will be offered to you.
Half moon Island is home to a colony of gentoo penguins and is a nesting ground for arctic terns and kelp gulls. Whales are often seen here off the shore.

- Neko Harbor, grau on Andvord Bay, one of the most beautiful bays on the peninsula, surrounded by glaciers. The fauna is abundant and exceptional.

- Port Lockroy (Goudier Island), historic site of a former weather station transformed into a post office. Open to the public and composed of a museum and a souvenir shop, you can observe gentoo penguins there.

- Canal Lemaire known for the splendor of its steep cliffs that border the passage filled with icebergs. Picturesque with protected waters as calm as a lake, a rare event in these seas.

Brown Bluff and its singular volcanic geology with its breathtaking volcanic tuff cliff, its penguins and snow petrels.
 Trinity Island (Palmer Archipelago) where you will discover many shipwrecks as well as whale bones. A very active colony of gentoos is present, and fur seals like to bask in the sun.
 Weddell Sea and its majestic tabular icebergs.

If the weather and the sea allow us, we may have the opportunity to cross the legendary Cape Horn. The southernmost point of the lands attached to North America, at the south end of Tierra del Fuego. A 425 m high cliff, located on an island in Chilean territorial waters, Cape Horn marks the northern limit of the Drake Passage, and the meridian that crosses it defines, from the cape to Antarctica, the border between the Pacific Ocean and the Atlantic Ocean.

If the weather and the sea allow us, we may have the opportunity to cross the legendary Cape Horn. Southernmost point of the lands attached to North America, at the south end of Tierra del Fuego. A 425 m high cliff, located on an island in Chilean territorial waters, Cape Horn marks the northern limit of the Drake Passage, and the meridian that crosses it defines, from the cape to Antarctica, the border between the Pacific Ocean and the Atlantic Ocean.

Day 21

Ushuaia

Disembarkation at 10 a.m. after a last breakfast on board.

ADVENTURE AND ECOTOURISME CRUISES









POLAR POD MISSION

Witness the greatest polar expedition of modern times and discover the Polar POD as it drifts through the Southern Ocean !

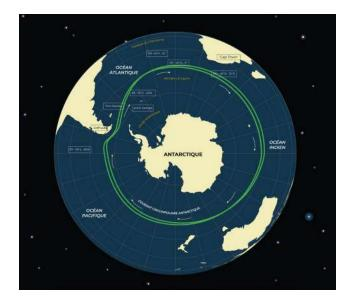
Designed and produced by Jean-Louis Etienne, the Polar POD will be an essential French contribution to the program of the United Nations Decade of Ocean Science for Sustainable Development 2021-2030. Be the privileged witnesses of this unique adventure aimed at measuring the major polar issues.

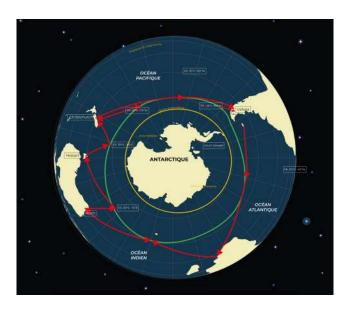
Observe the Polar POD and take a seat on board for relief/refueling missions. Be the first to discuss with scientists and crew members of the expedition, experience and share the strong emotions of this exceptional scientific journey.

Be at the heart of our adventure !



Polar POD drift course Rotations route ensured by the ship PERSEVERANCE







Atlantic Ocean

Pacific Ocean

Indian Ocean

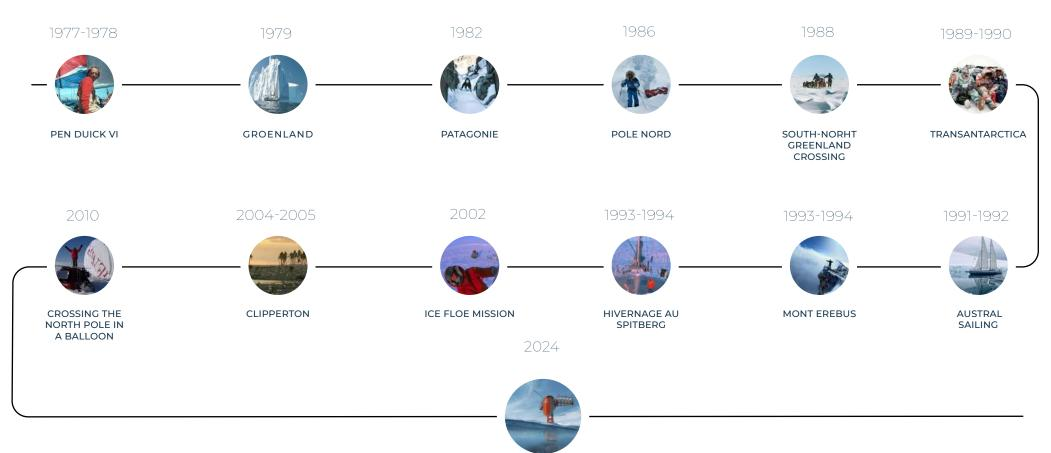


"The traveler doesn't leave just to see, he seeks this world that will resonate with his inner expectations."

JEAN-LOUIS ÉTIENNE

Originally from Tarn, a doctor by training, renowned explorer and determined dreamer, Jean-Louis Etienne has amazed three generations of French people with his journeys on the oceans and in the polar regions. At 76, Jean-Louis Etienne had lost none of his love for nature and great adventures.

This modern-day Jules Verne, who dedicated his life to the cold lands, invites you to join him aboard his sailboat Perseverance to share unique moments of ecotourism. To be on board of this mythical sailboat which will be used for the most daring expedition ever carried out is to be an actor in the Polar POD adventure.



HIS EXPEDITIONS

INQUIRIES & INFORMATIONS

+ 33 6 95 61 44 72

info@bateauperseverance.com



Jean-louis Etienne

TI

www.bateauperseverance.com

Copyright © 2023. Perseverance. All rights reserved. Architecte Olivier PETIT / VPLP - Construction chantier PIRIOU Photos © Florian LEDOUX - Photos @ FÉRIAL Illustrations © Nicolas Gagnon